RESEARCH

Open Access



Biogeophysical and physiological processes drive movement patterns in a marine predator

Lucy A. Howey^{1,3*}, Bradley M. Wetherbee², Emily R. Tolentino³ and Mahmood S. Shivji¹

Abstract

Background: Blue sharks (*Prionace glauca*) are among the most abundant and widely distributed of oceanic elasmobranchs. Millions are taken annually in pelagic longline fisheries and comprise the highest component of auctioned fin weight in the international shark fin trade. Though studies of blue sharks outnumber those of other large pelagic sharks, the species' complicated and sexually segregated life history still confound current understanding of Atlantic movement patterns. Lack of detailed information regarding movement and vertical behavior continues to limit management efforts that require such data for stock assessment and sustainable catch modeling. Therefore, this study aims to describe behavioral and ecological patterns distinct to aggregating and migrating blue sharks, and compare the findings to existing Atlantic movement models.

Results: Data collected from 23 blue sharks instrumented with pop-up satellite archival tags were used in statistical predictive regression models to investigate habitat use during a localized aggregation in the northwest Atlantic, while undergoing seasonal migrations, and with respect to environmental variables. Deployment durations ranged from 4 to 273 days, with sharks inhabiting both productive coastal waters and the open ocean, and exhibiting long-distance seasonal movements exceeding 3700 km. While aggregating on the continental shelf of the northwest Atlantic, blue sharks displayed consistent depth use independent of sex and life stage, and exhibited varied response to environmental (temperature and chlorophyll *a*) factors. As sharks dispersed from the aggregation site, depth use was influenced by bathymetry, latitude, demography, and presence in the Gulf Stream. Mature females were not observed at the New England tagging site, however, two mature females with recent mating wounds were captured and tagged opportunistically in The Bahamas, one of which migrated to the Mid-Atlantic Ridge.

Conclusions: Vertical behaviors displayed by blue sharks varied greatly among locales; depth use off the continental shelf was significantly greater, and individuals exhibited a greater frequency of deep-diving behavior, compared to periods of aggregation on the continental shelf. Sexual segregation was evident, suggesting mature and immature males, and immature females may be subjected to high levels of anthropogenic exploitation in this region during periods of aggregation. Analysis of the spatio-temporal tracks revealed that nine individuals traveled beyond the United States EEZ, including a mature female captured in The Bahamas that migrated to the Mid-Atlantic Ridge. These results reflect and augment existing Atlantic migration models, and highlight the complex, synergistic nature of factors affecting blue shark ecology and the need for a cooperative management approach in the North Atlantic.

Keywords: Blue shark, Pelagic, Sexual segregation, Migration, Movement, Satellite tracking, Atlantic Ocean, Vertical behavior, Aggregation

Nova Southeastern University, Fort Lauderdale, Florida, USA

³Microwave Telemetry, Inc., 8835 Columbia 100 Parkway, Suites K & L,

Columbia, MD, USA

Full list of author information is available at the end of the article



© The Author(s). 2017 **Open Access** This article is distributed under the terms of the Creative Commons Attribution 4.0 International License (http://creativecommons.org/licenses/by/4.0/), which permits unrestricted use, distribution, and reproduction in any medium, provided you give appropriate credit to the original author(s) and the source, provide a link to the Creative Commons license, and indicate if changes were made. The Creative Commons Public Domain Dedication waiver (http://creativecommons.org/publicdomain/zero/1.0/) applies to the data made available in this article, unless otherwise stated.

^{*} Correspondence: lhowey@microwavetelemetry.com

¹Save Our Seas Shark Research Center and Guy Harvey Research Institute,

Background

As a central component of animal ecology, movement enables animals to respond to their environment, increase growth and survival, optimize foraging efforts, and increase reproductive success [1]. The operational scale and pattern of marine animal movement varies widely among taxa, and understanding the relationship between a species and its environment is vital for effective conservation and management [2-5]. Since apex predators often provide structural integrity for marine food webs, and exhibit naturally slow population growth, fisheries regulation and protection of elasmobranchs and large teleosts have become high priority in the last decade [6-10]. Multilateral management of animals that migrate across political boundaries requires international cooperation and an accurate description of transboundary and shifting spatial use [11, 12].

Blue sharks (*Prionace glauca*) are ectothermic, largebodied elasmobranchs, common in temperate and tropical waters, and exhibit changes in spatial distribution through wide-ranging and complex annual migrations [13–15]. Increasing catch rates [16] and a high prevalence in the international fin trade [17, 18] are potential causes of population declines [19, 20] and further the need for global management [21]. Effective management of blue sharks, in-part, hinges on identifying stocks and characterizing population structure based on migratory patterns, habitat use, and the differences displayed by demographic group when quantifying such behaviors.

Catch records and genetic evidence suggest distinct northern and southern Atlantic stocks of blue sharks [21-23], which exhibit limited movement across equatorial boundaries [14, 22, 24]. A 40-year National Marine Fisheries Service (NMFS) Apex Predator Program markrecapture study of >100,000 blue sharks, many of which were tagged off the coast of New England during seasonal abundances [24], has served as the basis of a North Atlantic movement model [22, 25, 26]. In the western Atlantic, mature male and immature blue sharks (of both sexes) are commonly observed between May and October on the US North Atlantic continental shelf. This coincides with the New England recreational fishing season and may subsequently result in the increased targeting of blue sharks [27]. The aggregation's proximity to land and shallow continental shelf waters, which range from 60 to 200 m depth at the shelf edge [28–30], is atypical of pelagic and epipelagic sharks [31] suggesting that this area is of life-history importance. Blue shark prey, which consists primarily of cephalopods and teleosts, is locally abundant during this time [32], suggesting that seasonal occurrence of blue sharks is related to feeding [22]. The incidence of mating wounds and presence of sperm in the less commonly observed females (both mature and immature) suggests that some mating occurs during this summer aggregation [22, 24, 33]. In the late summer, these sharks embark on migrations, traveling as far south as the Caribbean and South America [15, 25]. Sub-adult females may ride current systems (i.e., Gulf Stream) to the eastern Atlantic [25]. Sexual segregation is evident across the Atlantic basin and data modeling suggests that mating in the northern hemisphere occurs in the spring and summer [25]. Blue shark literature suggests a yearly reproductive cycle and gravid females are common in the winter near the Canary Islands and the north African coast [25, 33, 34]. Parturition occurs during early spring in Mediterranean nursery grounds and off the Iberian Peninsula, and particularly near the Azores [26, 35, 36]. Poleward migrations of sexually segregated populations occur during spring and summer and complete the annual circuit.

Accurate description of vertical behavior is an important component in migration modeling. The ability to describe, not only where an animal moves, but how it moves, is especially important for sexually segregated species that are exposed to fluctuating abiotic and biotic variables while moving long distances. Several acoustic and active tracking studies of Atlantic blue sharks have yielded fine-scale vertical movement and behavioral data that provide insight into post-release recovery, depth use, and physiology [37, 38]. In both the Atlantic and Pacific, blue sharks routinely demonstrate oscillatory dives between the surface and 400 m and exhibit diel variation in depth. These behaviors are often ascribed to hunting and behavioral thermoregulation [37, 39]. However, existing Atlantic movement models of blue sharks have omitted vertical components because advances in technology have only recently made this possible.

Satellite tracking technology has become a key component in answering habitat-related questions associated with migratory marine animals that occupy large niches, such as whales [4, 5], turtles [40], teleosts [41-45], and elasmobranchs [31, 46, 47] including blue sharks [15]. In this study, pop-up satellite archival tags (hereafter referred to as PSATs) providing depth, temperature and light-based geolocation data, enabled empirical testing of several hypotheses: 1) high abundance of blue sharks on the US continental shelf during summer months supports a physiological process (i.e., reproduction or feeding), 2) long-term movements observed via sequentially point-measured satellite tracking in the northwest Atlantic align with, and extend existing migration models that are based on mark-recapture data, and 3) demographic groups common in the western Atlantic exhibit distinct habitat use that is directly dependent on (a) biotic variables (e.g., chlorophyll, SST, bathymetry, ambient pressure[depth] and temperature).

Methods

Shark capture and handling

Blue shark tagging occurred at three separate tagging sites. Near Martha's Vineyard, MA, USA, sharks were captured on rod and reel using Atlantic mackerel (Scomber scombrus) or bluefish (Pomatomus saltatrix) baited circle hooks from sport fishing boats (Table 1). Once captured, a rope was placed around the caudal fin and the shark was suspended in the water alongside the vessel for tagging, length measurement and determination of sex and maturity. Sharks were tagged with a NMFS Apex Predator program M dart tag [14] and with a PSAT tag (Standard Archival or X-Tag, Microwave Telemetry, Inc., Columbia, MD) anchored into the dorsal musculature on opposing sides of the dorsal fin. PSATs were anchored with plastic umbrella darts [48] with 20 cm of 220-lb test monofilament encased in surgical silicone tubing. Combined angling and handling time averaged 22.5 min (SE ± 2.61) and hooks were removed prior to release. A small tissue sample was taken from each shark for a genetics study and to provide a genetic fingerprint of each individual. Release location, time, water temperature and bottom depth were recorded for each tagged shark.

Additional blue sharks were opportunistically captured and tagged with PSATs by NMFS observers aboard longline vessels in the southern north Atlantic, and during an unrelated study in Cat Island, The Bahamas (Table 1). In The Bahamas, animals were captured on baited hand lines [31], and research was conducted under the Cape Eleuthera Institute (CEI) research permit (MAF/FIS/17 & MAF/FIS/34) issued by the Bahamian Department of Marine Resources.

Satellite tag details

Standard Rate (SR) and High Rate (HR) X-Tags and Standard Archival Tags (Microwave Telemetry, Inc., Columbia, MD, USA) were used for this study. X-Tags were 12×3.2 cm (excluding antenna) and weighed 40 g in air. Standard Archival Tags were 16.6 × 4.1 cm (excluding antenna) and weighed 65 g in air. At a preprogrammed pop-up date (between 30 and 273 days for this study), the release mechanism corroded the link allowing the tag to detach from its tether and float to the surface to transmit data through the Argos satellite system. Tags were also programmed to detach under conditions of constant depth or after reaching a depth where the physical integrity of the tag may be compromised. Depending on the length of deployment, SR tags provide 15-60 min interval time-series depth and temperature records, and in the event that a SR tag was recovered, 2-min records could be extracted. Tags implement data compression techniques prior to transmission, and as a result, selected depth and temperature values in transmitted SR datasets may be identified as delta limited and not represent the full extent of vertical or temperature range [49]. Specifically, the depth of the shark corresponding to a depth record marked by a delta limited dive or ascent and may have actually represented deeper or shallower depths than indicated. Delta limited temperature records followed a comparable pattern. Nonetheless, all delta limited values were included in the analyses. Additionally, the SR tag's onboard algorithm calculates daily sunrise and sunset times from 2-min recorded light levels. Daily geolocations are subsequently calculated from the transmitted daily sunrise and sunset times (error at best $\pm 1^{\circ}$ latitude and $\pm 0.5^{\circ}$ longitude). HR tags, programmed for 30-day deployments, provided time-series depth and temperature records at approximately five-minute intervals but do not provide location estimates. Because of battery and Argos system throughput limitations, only a subset of transmitted records may be received through the satellite system. From the tags used in this study, transmitted SR depth resolution is 5.4 m, and recovered SR depth resolution was 0.34 m. HR depth resolution was 1.34 m. The temperature resolution for all tags (SR and HR) ranged between 0.16 to 0.23 °C [50].

Data treatment

All available geolocations from SR tags were processed with a state-space unscented Kalman filter with sea surface temperature (UKFSST) [50]. Bounds were initially applied to tracks (Longitude bounds: 30 °W to 100 °W, Latitude bounds: Equator to 60 °N) to remove erroneous location estimates prior to processing. The NOAA Optimum Interpolation Sea Surface Temperature V2 dataset served as the weekly, one-degree SST field [51, 52] and daily maximum temperature records provided daily SST estimates. For days without a transmitted maximum temperature, local polynomial smoothing was applied to approximate missing values [53]. After UKFSST processing, a bathymetric correction was applied to create the final estimated track and remove erroneous location estimations, such as those on land [54, 55]. The UKFSST estimated positions combined with the corresponding variance parameters were used to construct utilization distributions [53]. All location analyses were completed with the "analyzepsat" package in R [53-56].

To visualize the on-shelf spatial distribution with respect to primary production, chlorophyll a concentration data were obtained from the NOAA CoastWatch dataset Chlorophyll *a* Aqua Modis Global Science Quality (Monthly Composite) [57]. In order to combine data over three years of the study, the chlorophyll concentrations for corresponding months were averaged from the study years (2007–2009). Due to the exponential distribution of chlorophyll concentrations, data were initially

Q	Deployment date	Tag type	Tagging site	Deployment location	End date	End location	Sex	Stage of maturity	Fork length (cm)	Habitat relative to continental shelf
43908 (S1)	6/16/2007	Archival HR	NW Atlantic Shelf	40.86 °N, 71.23 °W	7/1/2007	40.82 °N, 71.61 °W	Σ	MI	214	Excluded ^a
43915 (S2)	6/18/2007	Archival HR	NW Atlantic Shelf	40.90 °N, 70.86 °W	6/22/2007	39.59 °N, 71.96 °W	Z	M	209	Excluded ^a
43953 (S3)	6/19/2007	Archival SR	NW Atlantic Shelf	40.93 °N, 70.86 °W	8/1/2007	40.86 °N, 66.82 °W	Z	M	212	On/Off
43954 (S4)	6/19/2007	Archival SR	NW Atlantic Shelf	40.94 °N, 70.89 °W	7/8/2007	40.82 °N, 71.61 °W	Σ	Z	235	On
43963 (S5)	6/17/2007	Archival SR	NW Atlantic Shelf	40.90 °N, 70.84 °W	6/23/2007	40.74 °N, 71.15 °W	ш	M	171	On/Off
43968 (S6)	8/15/2007	Archival SR	NW Atlantic Shelf	41.08 °N, 70.81 °W	9/12/2007	40.29 °N, 70.70 °W	Σ	M	184	On/Off
43973 (S7)	6/17/2007	Archival SR	NW Atlantic Shelf	40.90 °N, 70.88 °W	6/23/2007	41.71 °N, 68.85 °W	ш	M	154	On/Off
43984 (S8)	8/13/2007	Archival SR	NW Atlantic Shelf	41.04 °N, 70.62 °W	2/13/2008	31.00 °N, 59.15 °W	Σ	Z	241	On/Off
43985 (S9)	9/14/2007	X-Tag SR	NW Atlantic Shelf	40.93 °N, 70.99 °W	10/22/2007	36.47 °N, 64.47 °W	Σ	Z	246	On/Off
43987 (S10)	9/14/2007	X-Tag SR	NW Atlantic Shelf	40.88 °N, 70.93 °W	12/5/2007	38.12 °N, 68.76 °W	Σ	M	188	On/Off
44004 (S11)	9/13/2007	X-Tag SR	NW Atlantic Shelf	40.85 °N, 70.92 °W	9/25/2007	39.22 °N, 67.63 °W	Z	M	218	On/Off
44014 (S12)	8/13/2007	Archival SR	NW Atlantic Shelf	41.04 °N, 70.58 °W	2/13/2008	18.73 °N, 67.34 °W	Σ	Z	297	On/Off
44047 (S13)	9/13/2007	X-Tag SR	NW Atlantic Shelf	40.86 °N, 70.92 °W	4/13/2008	38.38 °N, 66.45 °W	Z	M	211	On/Off
44061 (S14)	9/13/2007	X-Tag SR	NW Atlantic Shelf	40.86 °N, 70.92 °W	10/10/2007	36.89 °N, 69.26 °W	Z	Z	249	On/Off
85894 (S15)	10/12/2008	Archival SR	NW Atlantic Shelf	42.09 °N, 70.31 °W	7/12/2009	26.55 °N, 73.32 °W	ш	M	170	On/Off
85895 (S16)	4/26/2009	Archival SR	Sargasso Sea	26.45 °N, 70.07 °W	8/31/2009	31.06 °N, 57.72 °W	ш	M	163	Off
85900 (S17)	8/30/2008	X-Tag SR	NW Atlantic Shelf	40.89 °N, 70.89 °W	10/30/2008	39.14 °N, 71.72 °W	Z	M	172	On/Off
85902 (S18)	8/31/2008	Archival SR	NW Atlantic Shelf	41.03 °N, 70.65 °W	11/10/2008	37.90 °N, 70.44 °W	Σ	M	176	On/Off
85903 (S19)	9/1/2008	Archival SR	NW Atlantic Shelf	41.08 °N, 70.84 °W	3/1/2009	37.19 °N, 74.81 °W	ш	M	167	On/Off
115974 (S20)	5/19/2015	X-Tag SR (Recovered)	The Bahamas	24.13 °N, 75.33 °W	11/4/2015	32.80 °N, 38.60 °W	ш	M	215	Off ^b
Stage of maturi ^a Excluded from ^b Excluded from	Stage of maturity denoted as IM (immature) and M (mature) "Excluded from all habitat (on-shelf versus off-shelf) analyses "Excluded from linear mixed effects models since this indivic	stage of maturity denoted as IM (immature) and M (mature) "Excluded from all habitat (on-shelf versus off-shelf) analyses since High Rate tags do not include location estimation (and thus presence on/off continental shelf could not be confirmed) "Excluded from linear mixed effects models since this individual was the only mature female, but included in off-shelf summary statistics	High Rate tags do not i as the only mature femē	include location estimation ale, but included in off-shel	and thus presei (and thus statis	nce on/off continental sh tics	nelf coul	d not be conf	îrmed)	

 Table 1 Biological information for animals instrumented in the study

 ID
 Deployment date
 Tag type
 Tagging site

Howey et al. Movement Ecology (2017) 5:16

transformed $(\log_{10}[x + 1])$ to evaluate the arithmetic mean, and mean values were subsequently back-transformed.

Depth and temperature records from the first and last days of deployment were removed prior to the analysis to ensure the evaluation of natural behavior. UKFSST tracks provided information regarding position on or off the continental shelf based on the 200 m threshold [29]. For each UKFSST estimated position, bottom depth was retrieved from the one-minute (Lat/Long) resolution ETOPO1 Global Relief bathymetry dataset [55]. If bottom depth surpassed the approximate continental shelf edge depth of 200 m, the location (and the corresponding day's depth and temperature data) was identified as being off the shelf. The remaining data were classified as located on the shelf. Next, all data were classified based on presence in the Gulf Stream, which was defined as area encompassed by the 20 °C SST contour. If daily maximum temperature was greater than 20 °C, then that day's corresponding data (depth and temperature) records were considered to be in the Gulf Stream [58]. The remaining data were considered outside of the Gulf Stream. This temperature threshold method was more reliable than location based methods, due to the inherent error in light-based geolocations and the abrupt SST gradients in the North Atlantic. From the daily UKFSST estimated positions, corresponding sunrise and sunset times were calculated. Crepuscular periods, dawn and dusk, were assigned to data that fell within one hour before sunrise or after sunset. Remaining data were designated day or night. Additionally, a daily distance metric (measured in km/day) was calculated for each individual that exhibited movement across the 40th parallel north (40 °N) (n = 9). To test the null hypothesis that level of relative dispersal by an individual in spatially delineated focal areas does not differ, a two-sample t-test was performed with a sample from productive waters (≤40 °N) and a sample from an area with lower primary productivity (≥ 40 °N).

Statistical analyses

R 2.15.3 was used for all analyses [59]. A significance level of 0.05 was used in all statistical analyses, and Spearman's rank was used for reported correlations. To evaluate vertical behavior and the concomitant temperature selection across environments encountered in this study, linear mixed effects models were constructed to specifically investigate how depth and temperature use varied among habitats and demographic groups (see Additional file 1). Only data from SR tags were considered because HR tags do not provide the necessary location estimates required for determination of location relative to the shelf (Table 1). Additionally, in comparing demographic groups, we excluded the single mature female dataset (Table 1). In all models, a random effect was modeled for each individual shark to account for repeated observations from each individual. The first model considered the response variables of daily mean depth as a function of the interaction between the continental shelf (marked by a 200 m bathymetry threshold) and Gulf Stream (identified by 20 °C SST threshold) factors (Table 2). In subsequent models, data were partitioned based on location relative to the continental shelf habitat. For both the on-shelf and off-shelf habitats, day and night mean depth and temperature (for each day) were independently modeled as the response to the additive effect of diel period (day and night), demographic group (immature females, immature males, and mature males), and Gulf Stream (inside or outside) (Table 2). Response variables were Box-Cox transformed prior to analysis. All models were assessed for violations to model assumptions. Issues of unequal variance between factor levels were resolved by adding a heteroscedastic variance structure to the models. Issues of residual correlation, identified with an autocorrelation function plot, were accounted for with an autoregressive moving average (ARMA) correlation structure [60], using the "nlme" package in R [61]. For model results indicating a significant factor, simultaneous tests for general linear hypotheses with Tukey contrasts were applied with the "multcomp" package in R [62, 63].

Results

A total of 33 tags was deployed on blue sharks between June 2007 and May 2015 (16 Standard Archival Pop-up Tags, 2 High Rate Archival Pop-up Tags, and 15 X-Tags). Most tags (n = 29) were deployed in the northwest Atlantic (24 males, 5 females) on the continental shelf, south of Martha's Vineyard, MA, USA. Two tags were deployed in the southern North Atlantic (one male and one female). The remaining two tags were deployed on adult females near Cat Island, The Bahamas. Both individuals had noticeable mating wounds, however the larger mature female had deep, and presumably fresh (estimated ≤ 2 weeks, personal observation), mating wounds (Fig. 1).

Data were retrieved from 23 tags (69.7%). However, three individuals appear to have died based on flat depth profiles following release and were omitted from all analyses. After two months at liberty, tag 85900 (deployed on immature male, S17) was most likely consumed by a predator, evidenced by an elevated temperature range and lack of recorded light levels. Therefore, only data from the period prior to suspected consumption were analyzed. The mature female (115974, S20) tagged in The Bahamas was captured by a European longlining vessel (32.8 °N, 38.6 °W); its tag was recovered and a complete archived dataset was retrieved. This individual was excluded from the statistical models pertaining to

Model	Habitat	Response variable	Fixed effects	Correlation structure	Variance structure
1	All habitats	Daily mean depth	Shelf*Gulf	Х	Х
2	On-shelf habitat	Daily day/night mean depth	Period + Demographic Group + Gulf Stream		Х
		Daily day/night mean temperature	Period + Demographic Group + Gulf Stream	Х	Х
3	Off-shelf habitat	Daily day/night mean depth	Period + Demographic Group + Gulf Stream	Х	Х
		Daily day/night mean temperature	Period + Demographic Group + Gulf Stream	Х	

Table 2 Summary of linear mixed effect models. See Additional file 1 for additional details

demographic group, but retained for general vertical and horizontal movement analyses.

The 20 useable datasets provided information on 9 immature males, 5 mature males, 5 immature females, and 1 mature female (Table 1). Percentage of archived data received by satellites ranged between 38 and 100% (mean \pm SD = 80.9 \pm 20.2%) and deployment durations averaged 86.9 \pm 83.8 days (range: 4–273 days) (Table 1). Tags provided a total of 203,489 depth records and 204,161 temperature records; however, the majority of these records were from recovered X-Tag 115974 (121,557 depth records; 121,557 temperature records). Delta limited temperature values comprised 5.6% of the total transmitted temperature dataset comprised of all individuals (51.3% delta limited increases and 48.7% delta limited decreases), and delta limited depth values comprised 4.6% of the collective transmitted depth




Fig. 1 Recent (estimated to have occurred within 2 weeks prior to capture) mating wounds observed on mature female (115974, S20) in The Bahamas. Image (a) is associated with zoomed-in inset (b), and image (c) is associated with inset (d). Photos are by Andy Mann

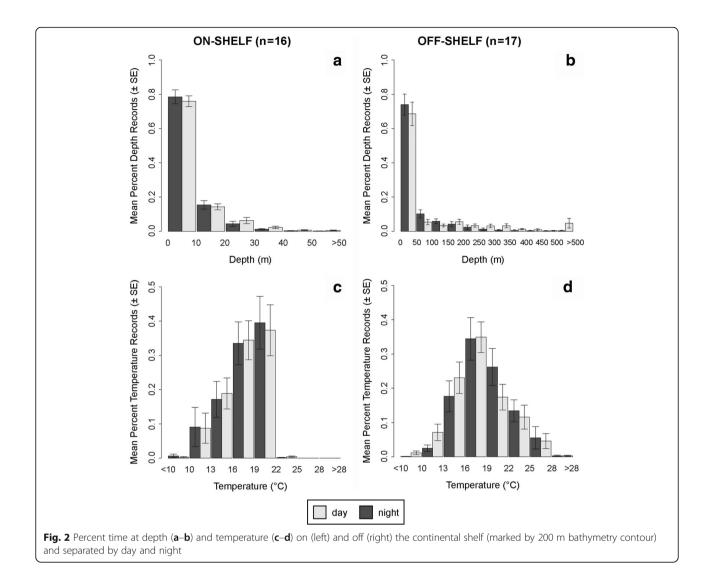
dataset from all sharks (53.3% delta limited dives and 46.7% delta limited ascents). Temperatures ranged between 3.9 and 31.3 °C; the coldest temperature was recorded by a mature male (43984, S8). Daily maximum tag-recorded temperatures, serving as a proxy for SST, ranged between 12.1 and 31.3 °C. The deepest depth recorded was 1291.1 m (\pm 5.14 m) by a mature male (44014, S12).

Daily depth range positively correlated with SST ($r_s = 0.52$, $P < 2.2 \times 10^{-16}$, n = 20) and daily temperature range positively correlated with SST ($r_s = 0.71$, $P < 2.2 \times 10^{-16}$, n = 20), so that higher surface temperatures corresponded to larger variations in daily depth and temperature. Daily maximum depth negatively correlated with latitude ($r_s = -0.81$, $P < 2.2 \times 10^{-16}$, n = 18), indicating that daily maximum depths increased as individuals traveled south to lower latitudes.

A significant interaction between the continental shelf and warm surface waters (SST >20 °C, indicating the Gulf Stream) predicted daily mean depth ($F_{1,1340} = 13.76$, $P = 2 \times 10^{-4}$). Post hoc analysis indicated that, independent of residence in warm waters (Gulf Stream, SST >20 °C), individuals used deeper waters off the continental shelf than on the shelf. On the shelf, presence in the Gulf Stream was not associated with mean depth differences. In contrast, off the shelf, the warm waters of the Gulf Stream were associated with increased depth, with a deeper mean depth associated with being inside the Gulf Stream compared to outside the Gulf Stream.

On-shelf habitat use

Of the tag-derived UKFSST positions available, 427 locations (40.7%) from 16 individuals (88.9% of considered individuals) occurred on the continental shelf (<200 m) between the months of May and November. Of these locations (n = 190), 44.5% were in waters with SST >20 °C. Individuals spent an average of 44.7 ± 36.0% of time in waters with SST >20 °C (range: 0–100%). SSTs from onshelf positions ranged between 12.1 °C and 23.1 °C and averaged 19.2 ± 2.2 °C. Sharks spent 72.0 ± 32.7% of time between temperatures 16–22 °C (Fig. 2). On the shelf, the mean maximum daily depth was 45.9 ± 25.8 m. The



on-shelf 95% utilization distribution contour varied in size between months, ranging between 390.60 km² (June) to 2158.37 km² (November) (Fig. 3). Correspondingly, daily linear movement (km/day) away from the aggregation site was significantly lower than daily movements in designated less productive regions (t = 1.20, P = 0.128).

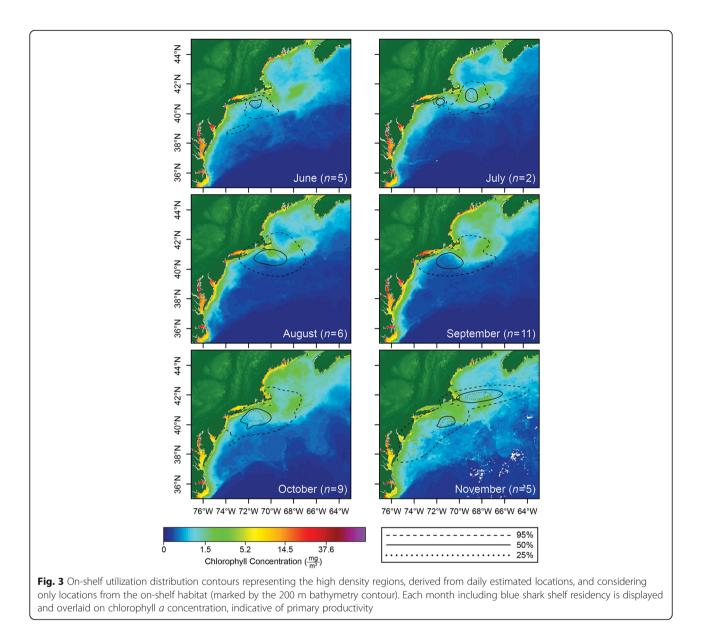
In the model predicting on-shelf day/night mean depth, none of the factors considered were significant predictors of depth (Period: $F_{1,890} = 0.003$, P = 0.9579; Demographic Group: $F_{2,13} = 1.34$, P = 0.2945; Gulf Stream: $F_{1,890} = 0.11$, P = 0.7386). In contrast, demographic group and the Gulf Stream were significant factors predicting on-shelf day/ night mean temperature (Demographic Group: $F_{2,13} = 8.91$, P = 0.0037; Gulf Stream: $F_{1,838} = 237.52$, P = <0.0001). However, diel period was not a significant factor (Period: $F_{1,838} = 3.18$, P = 0.0750). Specifically, mean temperatures were colder outside of the Gulf Stream compared to within the Gulf Stream. Immature females used lower mean

temperatures than the mature males and immature males. No other demographic differences were identified.

Off-shelf habitat use

Using the tag-derived UKFSST positions available, 786 locations from 17 individuals (94.4% of individuals) were registered off the continental shelf (bottom depth > 200 m), and 71.2% of these locations (n = 560) were in waters with SST >20 °C. Individuals spent an average of 58.8 ± 43.9% tracked time in waters with SST >20 °C (range: 0–100%). Off-shelf positions were recorded during all months and seasons of the year. SSTs from off-shelf positions ranged between 12.3 °C and 31.3 °C and averaged 22.56 ± 4.4 °C. Individuals spent 56.5 ± 20.6% of time between temperatures 16–22 °C (Fig. 2). Off the shelf, the mean maximum daily depth was 317.7 ± 192.9 m.

In the model predicting off-shelf daily day/night mean depth, all of the factors considered were significant



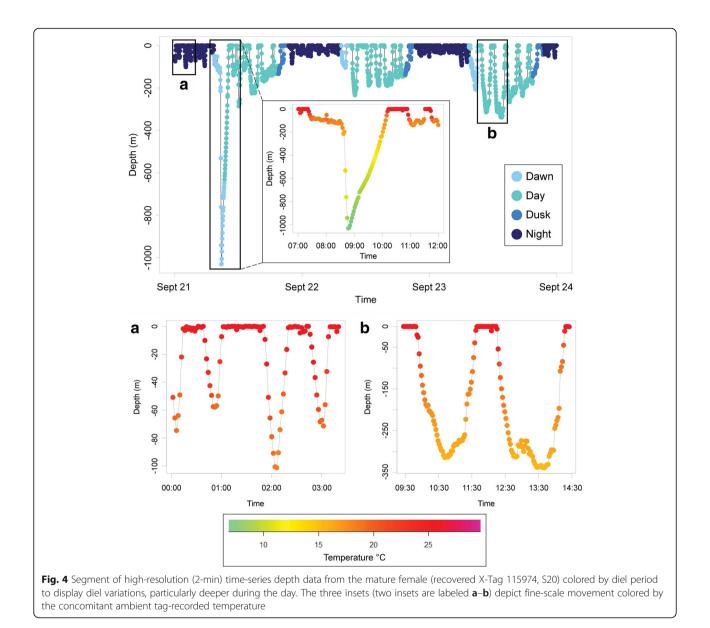
predictors of depth (Period: $F_{1,1794} = 60.96$, P = <0.0001; Demographic Group: $F_{2,13} = 5.48$, P = 0.0188; Gulf Stream: $F_{1,1794} = 28.90619$, P < 0.0001). Specifically, post hoc analysis indicated that individuals were deeper within the Gulf Stream than outside the Gulf Stream and deeper during the day than night. Additionally, mean depth of mature males was greater than that of immature males. No other demographic differences were identified.

For the model predicting off-shelf daily day/night mean temperature, both diel period and Gulf Stream factors were significant (Period: $F_{1,1618} = 21.35$, P = <0.0001; Demographic Group: $F_{2,13} = 0.54$, P = 0.5948; Gulf Stream: $F_{1,1618} = 149.76$, P < 0.0001). Specifically, warmer temperatures were recorded during the night compared to

day, and warmer mean temperatures were registered in the Gulf Stream compared to outside of the Gulf Stream.

Mature female 115974

High-resolution, 2-min depth and temperature time-series records were obtained from recovered X-Tag 115974 (S20), providing fine-scale details on vertical behavior. The distribution of day and night depth records differed for this individual (Mann-Whitney test: W = 801,560,541, $P < 2.2 \times 10^{-16}$). The median daytime depth was 112.3 m (IQR = 231.6 m), and the median nighttime depth was 27.2 m (IQR = 67.9 m). Depth use showed clear variation between diel periods (Fig. 4). Although mostly associated with the epipelagic zone, this blue shark made repeated,



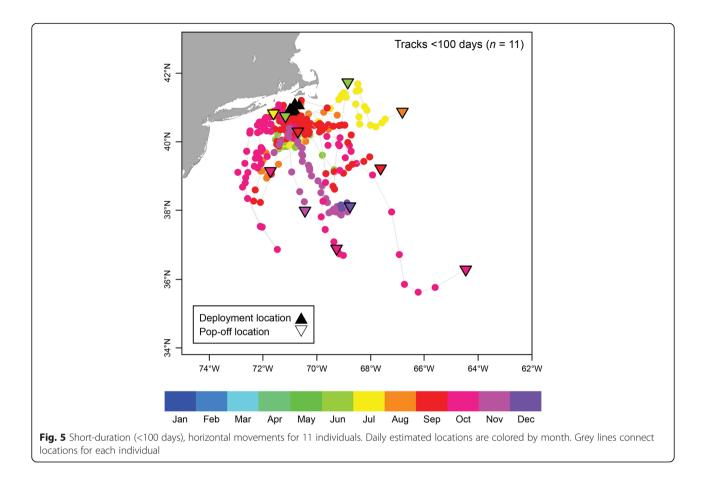
directed excursions through the water column, reaching a maximum of 1030.8 m depth.

Migratory movements

For sharks tagged with SR tags (n = 18), tracking durations ranged from 6 to 273 days. From the UKFSST location estimates available, time spent in the United States Economic Exclusive Zone (EEZ) averaged 79.0 \pm 33.0% time (range: 0–100% time). Three individuals entered or passed through The Bahamas' EEZ. Individuals tracked for less than 100 days (n = 11), provided data from spring, summer, and fall seasons. Figure 5 illustrates short-duration migrations, resulting in net displacements ranging between 32.6 km and 767.8 km. Individual tracks tended towards the south and east of the tagging location.

For all individuals tracked over 100 days (n = 7), longrange horizontal movements were recorded, resulting in net displacements ranging between 472.3 km and 3704.1 km (Figs. 6 and 7). Five individuals (44014, S12; 44047, S13; 43984, S8; 85894, S15; and 85903, S19) in this long-duration subset were tracked during winter months (December–February). All five were tagged on the continental shelf and all migrated away from the shelf in a south or southeast direction in October or November. While migrating, four of these individuals mostly occupied waters >20 °C while the remaining individual (85903, S19) primarily used waters <20 °C (Figs. 6 and 7).

The remaining long-distance tracks (85895, S16 and 115974, S20) resulted from transmitters deployed in the spring on females in the southern North Atlantic



(Figs. 6 and 7). Shark 85895 (S16), tracked from April to August, exhibited a net migration in a northeast direction and subsequently remained in this warm (SST >20 °C) area for the duration of tracked time, contrasting to observations of other individuals in this study. An additional mature female with obvious mating wounds (115974, S20) was tagged in The Bahamas in May 2015 (Fig. 1). This female began migrating within two weeks of tagging and was recaptured (32.8 °N, 38.6 °W) by a European longlining vessel, after 163 days at liberty. This represents the largest net displacement (3704.1 km) by a shark in this study (Figs. 6 and 7).

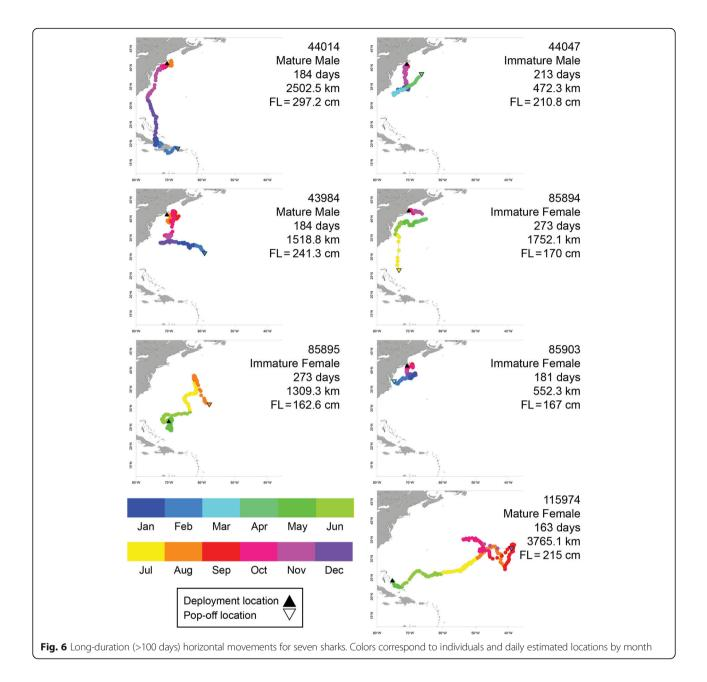
Discussion

PSATs proved to be an effective methodology to collect depth, temperature, and geolocation estimates from blue sharks during both coastal and migratory life phases, augmenting the limited data available to test movement hypotheses based on mark-recapture results from North Atlantic stocks. In addition to seasonally abundant mature males and immature (both sexes) blue sharks at an aggregation in the North Atlantic, this project opportunistically studied two adult females with recent mating wounds in the Caribbean (Fig. 1), which provided insight into mature female migration.

On-shelf habitat use and description of the Northwest Atlantic aggregation

Although blue sharks are most commonly associated with oceanic waters and occur at depths between 0 and 1160 m [64], sharks in this study exhibited high site fidelity during summer and fall months to an area encompassing 391–2158 km² on the shallow, neritic continental shelf of the northeastern U.S. While aggregating, blue sharks exhibited no significant depth differences based on presence in warm waters, between demographic groups, or diel period, suggesting shelf occupation is linked to a biological requirement of all demographics.

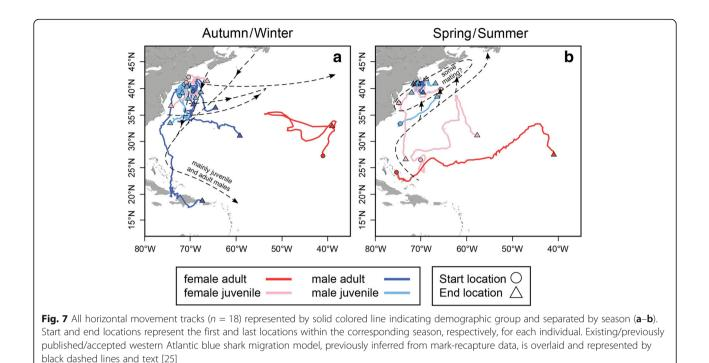
The blue sharks tracked in this study primarily used highly productive areas with chlorophyll *a* concentrations >1 mg/m³ and demonstrated lower rates of movement while aggregating than during migration, suggesting that primary productivity encourages site fidelity. The use of a distance metric in focal areas as a proxy for understanding daily dispersal of sharks would be beneficial in future studies. High primary productivity along with summer and fall elevations in species richness and food availability is well documented in the Narragansett Bay and Long Island Sound and coincided with summertime movements of blue sharks in this study



[19, 64–66]. Comprehensive stomach content analysis of specimens collected in this area report that seasonal diet consists of cephalopods and a wide variety of teleosts, including swordfish (*Xiphias gladius*) and sea ravens (*Hemitripteridae* sp.) [32], species known to exhibit distinct diel-vertical habitat use. If blue sharks, indiscriminate of demographic group, aggregate on the continental shelf to exploit prey resources, they will exhibit overlap with the vertical habitat of their prey. Swordfish have surface-orientated nighttime basking behavior, potentially associated with periods of extended digestion and recovery from foraging events, which possibly makes the teleost vulnerable to predators, and loosely aligns with

blue shark depths observed in this study [67]. Cephalopods exhibit strong patterns of diel vertical migration [68], and perhaps allows blue sharks to feed at night during periods of overlapping depth use. High seasonal productivity and localized abundance of blue shark prey items potentially explains the summer/fall aggregation of blue sharks, if sharks are capitalizing on prey abundance to gain energy reserves before undergoing energetically expensive long-distance migrations, similar to basking sharks (*Cetorhinus maximus*) [69].

Seasonal aggregations of sharks are often attributed to behaviors or processes related to reproduction [70]. Previous studies of the north Atlantic blue shark



aggregation have hypothesized that mating scars on subadult and immature females suggest that some mating, and subsequent storing of sperm, occurs opportunistically during this seasonal aggregation [22, 25, 71]. However, the absence of mature females reduces the likelihood that mating is the primary purpose of this aggregation. We further hypothesize that absent mature females are already pregnant and avoiding unnecessary exposure to aggressive copulation. If shelf occupation fulfills a reproductive role, vertical niche partitioning between demographics would be evident because it limits energetically expensive mating to periods of overlapping habitat use [72]. Yet, males and immature females tracked during this aggregation exhibited corresponding depth use but discrete temperature use, alluding to finescale distinctions in horizontal distribution of demographics, not captured with light-based locations obtained by PSATs. Ambient temperature is a physiological regulator in all ectothermic sharks. Females, however, occupied cooler temperatures than mature and immature males on the shelf suggesting temperature has sexspecific biological significance in this species. Female blue shark skin is regularly thicker than male skin, presumably evolving from aggressive mating strategies [33], but perhaps also allowing for occupation of cooler temperatures, and ultimately, an expanded fundamental niche. Therefore, horizontal separation by females lowers the possibility of encountering an unneeded mate without affecting the likelihood of encountering blue shark prey items that exhibit ubiquitous distribution and consistent diel vertical migrations, such as cephalopods.

Off-shelf depth and temperature use

All blue sharks demonstrated a change in depth use when embarking on fall migrations, displaying an expanded vertical niche and frequently diving below the thermocline. As sharks entered deeper waters, diel differences in depth and temperature use became evident. The biological significance of diurnal habitat use is unclear, since we cannot distinguish whether sharks select deeper water or cooler temperatures, because these variables are inherently associated. Carey and Scharold [37] suggested increased frequency and depth of blue shark dives represent hunting tactics employed by individuals searching for olfactory cues in the horizontally stratified ocean. Diel-depth differences may, therefore, be functionally associated with foraging [64]. Thus, switching prey types or decreased availability of prey off the shelf could explain these behaviors. However, prey types and foraging tactics of migratory blue sharks remain unknown. Ectothermic sharks typically seek physiologically optimal temperatures [37]. In this study, expanded vertical range off the continental shelf and the added effect of the Gulf Stream (SST >20 °C) resulted in deeper mean depths during migration. This indicates that the Gulf Stream is associated with blue shark vertical behavior only in the open ocean, off the shelf. This suggests that bathymetric availability primarily determines habitat use while temperature is a secondary determinant (as the Gulf Stream was not related to blue shark vertical behavior on the continental shelf). Of the five tracked individuals providing evidence of overwintering in lower latitudes, an immature female (85903, S20) and

immature male (44047, S13) both migrated to the same approximate area east of South Carolina, U.S. However, the immature male consistently used comparably warmer waters (SST >20 °C) than the immature female (SST < 20 °C). Considering the expansive geographic range, which inherently includes a wide temperature range, and the directed selection of certain temperatures, particularly by males, it is unlikely that blue shark seasonal migrations are solely motivated by temperature-related physiological constraints. While foraging and thermoregulation may influence expanded depth use off the shelf, these hypotheses are confounded by the added effect of simultaneously undergoing migration.

Though the mechanisms of migration are poorly understood in pelagic animals, it is reasonable to assume that blue sharks must receive and interpret navigational cues during migrations covering thousands of kilometers. One hypothesis suggests that migratory sharks, such as scalloped hammerheads (Sphyrna lewini), dive below the thermocline to ascertain magnetic cues necessary to navigate [39, 73-75]. High-resolution data collected from the mature female contained dives into the mesopelagic zone during its 3765 km migration, suggesting deep, directed dives may be related to long-distance movements [76]. Additionally, blue sharks may assess bathymetric formations or detect undersea landmarks during dives, particularly the continental shelf ledge, potentially relevant to north-south movements [37]. If bathymetric cues are causative factors of depth selection during migration, sharks would exhibit greater depth use during periods of directed long-distance movement. In addition to navigational cues, the functionality of deep dives may fully, or in part, pertain to a number of alternative behaviors, such as predator avoidance, conspecific interactive behavior, or following prey [70, 76-78]. Distinct hypothesis testing of the biological significance of deep diving was beyond the scope of this study, and continues to challenge scientists, despite recent advances of tracking technologies [76]. Unlike the mature males in this study, immature males remained in the northwest Atlantic, not undergoing long-distance movements, and consistently selected significantly shallower depths, indicating that net displacement is related to deeper depths used by migratory sharks.

Long-distance movements and comparison to Atlantic migration models

All blue sharks tagged in the northwest Atlantic moved southeast off the continental shelf (Fig. 7) [15, 25, 37]. Females did not exhibit mating wounds, however, if mating is closely followed by migration away from the shelf aggregation, it is possible that these females had not yet mated at the time of capture. One immature female traveled south to the tropics, and its tag reported from an area north of The Bahamas in July. The other immature female was tagged in southern waters in the spring, but made a net northeast migration to approximately 1600 km from the continental shelf aggregation in August. This further suggests that females may not return to the continental shelf in the spring and summer. Contrastingly, Atlantic blue shark movement hypotheses suggest males undergo northern migrations in the spring and annually return for summer residence on the continental shelf [22, 25]. An immature male (44047, S13), migrated northeast during March and April, and its tag released less than 500 km from the continental shelf aggregation, which supports annual philopatry to the shelf aggregation by males (Fig. 7). Remaining long-distance tracks concluded in February, prohibiting the assessment of springtime movements. However, current movement models hypothesize that northern movements do not commence until after February, which potentially explains the absence observed in our data [22]. Results from this study align with current blue shark migration hypotheses; however, both are inherently biased towards locations with large fishing efforts (i.e., northwest Atlantic). As such, future studies should aim to address deficiencies in geographical coverage.

Atlantic blue shark migration theory is especially deficient in describing mating areas or overlapping habitat for mature males and females. A single stock and an unstructured gene pool (authors' unpublished data) suggest an overlapping spatial area characterized by mixing of adults. This, and other studies, have observed that some mature blue sharks migrate south to the Caribbean in the winter and spring [15, 36, 77, 78]. Additionally, all immature male sharks tracked in this study remained in the North Atlantic, not undergoing long-distance migrations, further supporting the hypothesis that mature blue sharks migrate to lower latitudes for reproductive purposes. Though unobserved at the New England study site, two adult female blue sharks with fresh mating wounds (personal observation ≤ 2 weeks) were captured discretely in The Bahamas. One female, migrated approximately 3704.1 km to the Mid-Atlantic Ridge, roughly 600 km southwest of the Azores. Mark-recapture data from the western Atlantic proves that a small percentage of tagged individuals make transatlantic migrations to the Azores, coasts of Portugal and Spain, Canary Islands, African coast, and Cape Verde Islands [22]. Sightings of neonate blue sharks and mature females in advanced stages of pregnancy suggest Azorean waters may serve as a springtime parturition area [36]. However, the spatio-temporal gaps in mark-recapture data allow the potential that some portion of the population uses Caribbean waters as a stopover or interim area before crossing the Atlantic to pupping grounds. If fresh mating wounds indicate pregnancy, it is possible the aforementioned female captured in The

Bahamas was migrating to the eastern Atlantic adult female aggregation near the Azores [25]. This timeline suggests mature females may spend only several spring months in the Caribbean before departing to birthing areas and highlights the need to further examine the Caribbean as a potential mating area for North Atlantic blue sharks.

Conclusions

Observations of blue sharks in this study highlight several ecology- and conservation-related issues important to resource managers. Blue shark vertical behavior varied greatly among locales, and sexual segregation and seasonal site-faithfulness were evident from tracking data. Most noticeably, blue sharks aggregated on the continental shelf used cool temperatures (SST < 20 °C), shallow depths (mean maximum daily depth 45.9 \pm 25.8 m), and were possibly horizontally clustered by demographic group. As a consequence, densely aggregated (vertically and horizontally) juveniles and reproductive subadults are incidentally targeted when recreational and commercial fisheries are intensive in this region and could potentially affect Atlantic-wide populations of blue sharks [27]. High primary productivity and prey availability, absence of mature females, and distinct temperature use by immature females, suggests nutrient intake is the primary physiological need fulfilled in seasonally aggregating sharks on the northeast Atlantic continental shelf. Therefore, ecosystem and food web dynamics should be incorporated into management plans pertaining to this U.S. jurisdiction.

Seven tags were retained by individuals over multiple seasons and corresponded to existing Atlantic migration models. Highly migratory animals that navigate through international jurisdictions require multinational cooperative conservation plans, particularly sexually segregated animals such as blue sharks. For this level of management, detailed information regarding migration routes and movement ecology are necessary. Though absent from decades (and >100,000 blue sharks) of mark-recapture data collection, this needed resolution of data is now acquirable through satellite tagging surveillance. Three sharks entered the Bahamian EEZ, the only encountered jurisdiction in this study that offers protection to sharks. However, given the probable connectivity of western and eastern Atlantic blue shark populations, a single refuge is not sufficient to protect this highly mobile species, particularly if the Caribbean harbors a mating area as suggested by the recently mated females observed during this study. Further support for Atlantic-wide management is underscored by the long-distant movement and subsequent capture by a commercial fishery of one individual (S20) in a hypothesized pupping area [25, 36].

Wide-ranging migrations and sexually segregated seasonal aggregations highlight the complexity of blue

shark life history [21], and satellite tagging studies, often limited in sample size by research cost, have focused tagging efforts in one location, inadvertently targeting a distinct demographic from the population [15, 26, 64]. Quantifying the demographic-specific relationship between the environment and elicited behavioral response is integral in determining the motive(s) driving northwest Atlantic aggregations and migrations. Our results align with previous reports that blue sharks demonstrate variable, ocean-wide migrations, and adapt to differing habitats by modifying vertical behavior [15, 64]. However, demographic distinctions revealed by this study suggest that habitat is selected in response to physiological reguirements and warrants further directed study which considers the added effects of (a) biotic factors. The ongoing need to supplement deficits in current movement models coupled with the complex interplay of physiological requirements and restrictions, environmental variables, resource availabilities, and reproductive needs that dictate blue shark ecology supports the need for a collaborative, multilateral approach to future research studies and management plans.

Additional file

Additional file 1: Details regarding the models constructed to assess the effect of the continental shelf, Gulf Stream, period of day, and demographic group on the depth use of blue sharks in this study. (DOCX 13 kb)

Abbreviations

EEZ: Exclusive Economic Zone; HR: High Rate; PSAT: Pop-up satellite archival tag; SR: Standard Rate; SST: Sea surface temperature; UKFSST: Unscented Kalman filter with sea surface temperature

Acknowledgements

We are grateful for the generous support of the Guy Harvey Research Institute and the Save Our Seas Foundation, and we thank Paul and Christiane Howey for graciously providing tags for this study. Thank you to captains Vinny McCarthy, Josko Catipovic, and Scott Genereux for providing research vessels and field assistance. We gratefully acknowledge Larry Beerkircher for deploying additional tags through the NOAA observer program and Mark Bond for tagging the female blue sharks in The Bahamas, greatly extending the results of this study. Lance Jordan provided invaluable aid in the development of study design and manuscript review, Mukul Sonwalker assisted with statistical analysis, and Ben Galuardi and Tim Lam generously shared R code for horizontal analyses. Thank you to Vicki Devlin for aiding in graphics production, Sally Derrico for editing the manuscript, and Andy Mann for providing photos of the shark mating scars. We also thank Blanca Garcia for recovering and returning the mature female tag.

Funding

This research was funded by the Guy Harvey Research Institute and the Save Our Seas Foundation.

Availability of data and materials

The dataset supporting the conclusions of this article is available via www.datadryad.org (doi:10.5061/dryad.2qp66).

Authors' contributions

LAH, BMW, and MSS designed the study and performed the field work. LAH and ERT performed the data analyses. LAH wrote the manuscript. All authors read and approved the final manuscript.

Authors' information

This work was completed as LAH master's thesis at Nova Southeastern University in Fort Lauderdale, FL, USA.

Competing interests

Two authors, Lucy A. Howey and Emily R. Tolentino, are employed by Microwave Telemetry, Inc., the manufacturer of the satellite tags used in this study; this association had no influence on the results and conclusions reported in this study.

Consent for publication

Accompanying photographs are property of Matthew Potenski and Andrew Mann, who graciously provided the images and consent for publication.

Ethics approval

Instrumenting and handling of blue sharks in the United States was completed under guidelines and approval set forth by Nova Southeastern University's experimental ethics committee. Handling of blue sharks in The Bahamas was conducted under the Cape Eleuthera Institute (CEI) research permit (MAF/FIS/17 & MAF/FIS/34) issued by the Bahamian Department of Marine Resources.

Publisher's Note

Springer Nature remains neutral with regard to jurisdictional claims in published maps and institutional affiliations.

Author details

¹Save Our Seas Shark Research Center and Guy Harvey Research Institute, Nova Southeastern University, Fort Lauderdale, Florida, USA. ²Department of Biology, University of Rhode Island, Kingston, RI, USA. ³Microwave Telemetry, Inc., 8835 Columbia 100 Parkway, Suites K & L, Columbia, MD, USA.

Received: 6 January 2017 Accepted: 11 June 2017 Published online: 18 July 2017

References

- Kahler T, Roni P, Quinn T. Summer movement and growth of juvenile anadromous salmonids in small western Washington streams. Can J Fish Aquat Sci. 2001;58:1947–56.
- Block BA, Dewar H, Blackwell SB, Williams TD, Prince E, Farwell C, Boustany A, Teo SLH, Seitz A, Walli A, Fudg D. Migratory movements, depth preferences, and thermal biology of Atlantic bluefin tuna. Science. 2001;293:1310–4.
- Boustany AM, Davis SF, Pyle P, Anderson SD, Le Boeuf BJ, Block BA. Expanded niche for white sharks. Nature. 2002;415:35–6.
- Watkins WA, Daher MA, Dimarzio NA, Samuels A, Wartzok D, Fristrup KM, Howey PW, Maiefski RR. Sperm whale dives tracked by radio tag telemetry. Mar. Mammal Sci. 2002;18:55–68.
- Watkins WA, Daher MA, DiMarzio NA, Samuels A, Wartzok D, Fristrup KM, Gannon DP, Howey PW, Maiefski RR. Sperm whale surface activity from tracking by radio and satellite tags. Mar Mammal Sci. 1999;15:1158–80.
- Pauly D, Christensen V, Dalsgaard J, Froese R, Torres F Jr. Fishing down marine food webs. Science. 1998;279:860–3.
- Pauly D, Christensen V, Guénette S, Pitcher TJ, Sumaila UR, Walters CJ, Watson R, Zeller D. Towards sustainability in world fisheries. Nature. 2002;418:689–95.
- Jackson JBC, Kirby MX, Berger WH, Bjorndal KA, Botsford LW, Bourque BJ, Bradbury RH, Cooke R, Erlandson J, Estes J, Hughes TP, Kidwell S, Lange CB, Lenihan HS, Pandolfi JM, Peterson CH, Steneck RS, Tegner MJ, Warner RR. Historical overfishing and the recent collapse of coastal ecosystems. Science. 2001;293:629–38.
- Baum JK, Myers RA, Kehler DG, Worm B, Harley SJ, Doherty PA. Collapse and conservation of shark populations in the Northwest Atlantic. Science. 2003;299:389–92.
- Worm B, Sandow M, Oschlies A, Lotze HK, Myers RA. Global patterns of predator diversity in the open oceans. Science. 2005;309:1365–9.

- Weng KC, Foley DG, Ganong JE, Perle C, Shillinger GL, Block BA. Migration of an upper trophic level predator, the salmon shark *Lamna ditropis*, between distant ecoregions. Mar Ecol Prog Ser. 2008;372:253–64.
- 12. Musick JA, Burgess G, Cailliet G, Camhi M, Fordham S. Management of sharks and their relatives (Elasmobranchii). Fisheries. 2000;25:9–13.
- 13. Nakano H. Age, reproduction and migration of blue shark in the North Pacific Ocean. Bull Nat Res Inst Far Seas Fish. 1994;31:141–256.
- Kohler NE, Casey JG, Turner PA. NMFS cooperative shark tagging program, 1962-93: an atlas of shark tag and recapture data. Mar Fish Rev. 1998;60:1–87.
- Campana SE, Dorey A, Fowler M, Joyce W, Wang Z, Wright D, Yashayaev I. Migration pathways, behavioural thermoregulation and overwintering grounds of blue sharks in the Northwest Atlantic. PLoS One. 2011;6:e16854.
- Campana SE, Marks L, Joyce W, Kohler NE. Effects of recreational and commercial fishing on blue sharks (*Prionace glauca*) in Atlantic Canada, with inferences on the North Atlantic population. Can J Fish Aquat Sci. 2006;63:670–82.
- Clarke SC, McAllister MK, Milner-Gulland EJ, Kirkwood GP, Michielsens CGJ, Agnew DJ, Pikitch EK, Nakano H, Shivji MS. Global estimates of shark catches using trade records from commercial markets. Ecol Lett. 2006;9:1115–26.
- Clarke SC, Magnussen JE, Abercrombie DL, McAllister MK, Shivji MS. Identification of shark species composition and proportion in the Hong Kong shark fin market based on molecular genetics and trade records. Conserv Biol. 2006;20:201–11.
- Queiroz N, Humphries NE, Mucientes G, Hammerschlag N, Lima FP, Scales KL, Miller PI, Sousa LL, Seabra R, Sims DW. Ocean-wide tracking of pelagic sharks reveals extent of overlap with longline fishing hotspots. Proc Natl Acad Sci. 2016;113(6):1582–7.
- Heuter R, Simpfendorfer C. Case study: trends in blue shark abundance in the western North Atlantic as determined by a fishery-independent survey. In: Camhi M, Pikitch E, Babcock E, editors. Sharks of the Open Ocean: biology, fisheries and conservation. Oxford, UK: Blackwell Publishing; 2008. p. 236–41.
- Aires-da-Silva AM, Hoey JJ, Gallucci VF. A historical index of abundance for the blue shark (*Prionace glauca*) in the western North Atlantic. Fish Res. 2008;92:41–52.
- Casey J. Transatlantic migrations of the blue shark: a case history of cooperative shark tagging. In: World angling resources and challenges: proceedings of the first world angling conference; 1985. p. 253–68.
- Hazin FH, Boeckman CE, Leal EC, Lessa RP, Kihara K, Otsuka K. Distribution and relative abundance of the blue shark, *Prionace glauca*, in the southwestern equatorial Atlantic Ocean. Fish Bull. 1994;92:474–80.
- 24. Kohler NE, Turner PA, Hoey JJ, Natanson LJ, Briggs R. Tag and recapture data for three pelagic shark species: blue shark (*Prionace glauca*), shortfin mako (*Isurus oxyrinchus*) and porbeagle (*Lamna nasus*) in the North Atlantic Ocean. Collect Vol Sci Pap. 2002;54:1231–60.
- Nakano H, Stevens J. The biology and ecology of the blue shark, *Prionace glauca*. In: Camhi M, Pikitch E, Babcock E, editors. Sharks of the Open Ocean: biology, fisheries and conservation. Oxford, UK: Blackwell Publishing; 2008. p. 140–51.
- Stevens JD. Epipelagic oceanic elasmobranchs. In: Carrier JC, Musick JA, Heithaus MR, editors. Sharks and their relatives II: biodiversity, adaptive physiology, and conservation. Boca Raton, Florida: CRC Press, Taylor & Francis Group; 2010. p. 3–35.
- Skomal G, Babcock E, Pikitch E. Case study: blue and mako shark catch rates in the US Atlantic recreational fisheries as potential indices of abundance. In: Camhi M, Pikitch E, Babcock E, editors. Sharks of the Open Ocean: biology, Fisheries and Conservation. Oxford, UK: Blackwell Publishing; 2008. p. 205–12.
- 28. Stevens J. First results of shark tagging in the northeast Atlantic, 1972-1975. J Mar Biol Assoc. 1976;56:929–37.
- Wigley RL, Theroux RB. "Atlantic continental shelf and slope of the United States -macrobenthic invertebrate fauna of the middle Atlantic bight region faunal composition and quantitative distribution," 1981.
- 30. Scanlon KM. The continental slope off New England: a long-range sidescan-sonar perspective. Geo-Marine Lett. 1984;4:1–4.
- Howey-Jordan LA, Brooks EJ, Abercrombie DL, Jordan LKB, Brooks A, Williams S, Gospodarczyk E, Chapman DD. Complex movements, philopatry and expanded depth range of a severely threatened pelagic shark, the oceanic whitetip (*Carcharhinus longimanus*) in the western North Atlantic. PLoS One. 2013;8(2):e56588.

- Kohler N. Aspects of the feeding ecology of the blue shark, *Prionace glauca*, in the Western North Atlantic. 1988. Dissertations and Master's Theses (Campus Access). Paper AAI8811561.
- Pratt HL Jr. Reproduction in the blue shark, *Prionace glauca*. Fish Bull. 1979;77:445–70.
- 34. Munoz-Chapuli R. Ethologie de la reproduction chez quelques requins de l'Atlantique nord-est. Cybium. 1984;8:1–14.
- 35. Aires-da-Silva A, Ferreira R, Pereira J. Case study: blue shark catch-rate patterns from the Portuguese swordfish longline fishery in the Azores. In: Camhi M, Pikitch E, Babcock E, editors. Sharks of the Open Ocean: biology, fisheries and conservation. Oxford, UK: Blackwell Publishing; 2008. p. 230–5.
- Vandeperre F, Aires-da-Silva A, Santos M, Ferreira R, Bolten AB, Serrao Santos R, Afonso P. Demography and ecology of blue shark (*Prionace glauca*) in the central North Atlantic. Fish Res. 2014;153:89–102.
- 37. Carey FG, Scharold JV. Movements of blue sharks (*Prionace glauca*) in depth and course. Mar Biol. 1990;106:329–42.
- Skomal GB. Evaluating the physiological and physical consequences of capture on post-release survivorship in large pelagic fishes. Fish Manag Ecol. 2007;14:81–9.
- Klimley AP, Beavers SC, Curtis TH, Jorgensen SJ. Movements and swimming behavior of three species of shark in la Jolla canyon, California. Environ Biol Fish. 2002;63:117–35.
- Hays GC, Åkesson S, Godley BJ, Luschi P, Santidrian P. The implications of location accuracy for the interpretation of satellite-tracking data. Anim Behav. 2001;61:1035–40.
- Block BA, Dewar H, Farwell C, Prince ED. A new satellite technology for tracking the movements of Atlantic bluefin tuna. Proc Natl Acad Sci U S A. 1998;95:9384–9.
- Block BA, Teo SLH, Walli A, Boustany A, Stokesbury MJW, Farwell CJ, Weng KC, Dewar H, Williams TD. Electronic tagging and population structure of Atlantic bluefin tuna. Nature. 2005;434:1121–7.
- Lutcavage ME, Brill RW, Skomal GB, Chase BC, Howey PW. Results of pop-up satellite tagging of spawning size class fish in the Gulf of Maine: do North Atlantic bluefin tuna spawn in the mid-Atlantic? Can J Fish Aquat Sci. 1999;56:173–7.
- Sims DW, Queiroz N, Doyle TK, Houghton JDR, Hays GC. Satellite tracking of the World's largest bony fish, the ocean sunfish (*Mola mola* L.) in the north East Atlantic. J Exp Mar Bio Ecol. 2009;370:127–33.
- 45. Kerstetter DW, Luckhurst BE, Prince ED, Graves JE. Use of pop-up satellite archival tags to demonstrate survival of blue marlin (*Makaira nigricans*) released from pelagic longline gear. Fish Bull. 2003;101:939–48.
- Weng KC, Castilho PC, Morrissette JM, Landeira-Fernandez AM, Holts DB, Schallert RJ, Goldman KJ, Block BA. Satellite tagging and cardiac physiology reveal niche expansion in salmon sharks. Science (80-). 2005;310:104–6.
- Sims DW, Southall EJ, Richardson AJ, Reid PC, Metcalfe JD. Seasonal movements and behaviour of basking sharks from archival tagging: no evidence of winter hibernation. Mar Ecol Prog Ser. 2003;248:187–96.
- 48. Domeier ML, Kiefer D, Nasby-Lucas N, Wagschal A, O'Brien F. Tracking Pacific bluefin tuna (*Thunnus thynnus orientalis*) in the northeastern Pacific with an automated algorithm that estimates latitude by matching sea-surface-temperature data from satellites with temperature data from tags on fish. Fish Bull. 2005;103:292–306.
- Microwave. Telemetry, "Microwave Telemetry, Inc." [Online]. Available: http://www.microwavetelemetry.com/fish/. [Accessed: 03 Nov 2016].
- Lam CH, Nielsen A, Sibert JR. Improving light and temperature based geolocation by unscented Kalman filtering. Fish Res. 2008;91:15–25.
- NOAA, "NOAA Optimum Interpolation (OI) Sea Surface Temperature (SST) V2." [Online]. Available: http://www.esrl.noaa.gov/psd/data/gridded/data. noaa.oisst.v2.html. [Accessed: 01 Jan 2016].
- 52. Reynolds RW, Rayner NA, Smith TM, Stokes DC, Wang W. An improved in situ and satellite SST analysis for climate. J Clim. 2002;15:1609–25.
- Galuardi B, Lutcavage M. Dispersal routes and habitat utilization of juvenile Atlantic bluefin tuna, *Thunnus thynnus*, tracked with mini PSAT and archival tags. PLoS One. 2012;7(5):e37829.
- Galuardi B, Royer F, Golet W, Logan J, Neilson J, Lutcavage M. Complex migration routes of Atlantic bluefin tuna (*Thunnus thynnus*) question current population structure paradigm. Can J Fish Aquat Sci. 2010;67:966–76.
- Amante C, Eakins B, ETOPO1 1 arc-minute global relief model: procedures, data sources and analysis. 2009. [Online]. Available: https://www.ngdc.noaa. gov/mgg/global/global.html. Accessed 16 Feb 2016.
- 56. Galuardi B. Analyzepsat: Microwave telemetry PSAT analysis. 2012.

- NOAA, "Chlorophyll-a, Aqua MODIS, NPP." [Online]. Available: http://coastwatch. pfeg.noaa.gov/erddap/griddap/erdMHchlamday.html. [Accessed: 01 Jan 2013].
- Campana SE, Dorey A, Fowler M, Joyce W, Wang Z, Wright D, Yashayaev I. Migration pathways, behavioural thermoregulation and overwintering grounds of blue sharks in the northwest Atlantic. PLoS One. 2011;6(2):e16854.
- R Core Team. R: a language and environment for statistical computing. Vienna, Austria: R Foundation for Statistical Computing; 2013.
- Pinheiro J, Bates D. Mixed-effects models in S and S-plus. New York (NY): Springer-Verlag New York; 2000.
- Pinheiro J, Bates D, DebRoy S, Sarkar D. Nlme: linear and nonlinear mixed effects models. 2013.
- Hothorn T, Bretz F, Westfall P. Simultaneous inference in general parametric models. Biom J. 2008;50:346–63.
- 63. Hothorn T, Bretz F, Westfall P, Heiberger R, Schuetzenmeister A. Multcomp: simultaneous inference in general parametric models. 2013.
- Queiroz N, Humphries NE, Noble LR, Santos AM, Sims DW. Spatial dynamics and expanded vertical niche of blue sharks in oceanographic fronts reveal habitat targets for conservation. PLoS One. 2012;7(2):e32374.
- Sherman K, Grosslein M, Mountain D, O'Reilly J, Theroux R. The continental shelf ecosystem off the northeast coast of the United States. In: Postma H, Zijlstra J, editors. Ecosystems of the world 27: continental shelves. Amsterdam, The Netherlands: Elsevier; 1988. p. 279–337.
- 66. Stevens JD, Bradford RW, West GJ. Satellite tagging of blue sharks (*Prionace glauca*) and other pelagic sharks off eastern Australia: depth behaviour, temperature experience and movements. Mar Biol. 2010;157:575–91.
- Lerner JD, Kerstetter DW, Prince ED, Talaue-McManus L, Orbesen ES, Mariano A, Snodgrass D, Thomas GL. Swordfish vertical distribution and habitat use in relation to diel and lunar cycles in the western North Atlantic. Trans Am Fish Soc. 2013;142(1):95–104.
- Roper CFE, Young RE. Vertical distribution of pelagic cephalopods. Smithson Contrib to Zool. 1975;209:1–51.
- Skomal GB, Zeeman SI, Chisholm JH, Summers EL, Walsh HJ, McMahon KW, Thorrold SR. Transequatorial migrations by basking sharks in the western Atlantic Ocean. Curr Biol. 2009;19:1019–22.
- Jorgensen SJ, Arnoldi NS, Estess EE, Chapple TK, Ruckert M, Anderson SD, Block BA. Eating or meeting? Cluster analysis reveals intricacies of white shark (*Carcharodon carcharias*) migration and offshore behavior. PLoS One. 2012;7(10):e47819.
- Calich HJ, Campana SE. Mating scars reveal mate size in immature female blue shark *Prionace glauca*. J Fish Biol. 2015;86:1845–51.
- Humphries NE, Queiroz N, Dyer JRM, Pade NG, Musyl MK, Schaefer KM, Fuller DW, Brunnschweiler JM, Doyle TK, Houghton JDR, Hays GC, Jones CS, Noble LR, Wearmouth VJ, Southall EJ, Sims DW. Environmental context explains Lévy and Brownian movement patterns of marine predators. Nature. 2010;465(7301):1066–9.
- Klimley A. Highly directional swimming by scalloped hammerhead sharks, Sphyrna lewini, and subsurface irradiance, temperature, bathymetry, and geomagnetic field. Mar Biol. 1993;117:1–22.
- Jorgensen SJ, Klimley AP, Muhlia-Melo AF. Scalloped hammerhead shark Sphyrna lewini, utilizes deep-water, hypoxic zone in the Gulf of California. J Fish Biol. 2009;74:1682–7.
- Willis J, Phillips J, Muheim R, Diego-Rasilla FJ, Hobday AJ. Spike dives of juvenile southern bluefin tuna (*Thunnus maccoyii*): a navigational role? Behav Ecol Sociobiol. 2009;64:57–68.
- Howey LA, Tolentino ER, Papastamatiou YP, Brooks EJ, Abercrombie DL, Watanabe YY, Williams, Brooks A, Chapman DD, Jordan LKB. Into the deep: the functionality of mesopelagic excursions by an oceanic apex predator. Ecol Evol. 2016:1–15.
- Heithaus MR, Dill LM, Marshall GJ, Buhleier B. Habitat use and foraging behavior of tiger sharks (*Galeocerdo cuvier*) in a seagrass ecosystem. Mar Biol. 2002;140(2):237–48.
- Tavares R, Ortiz M, Arocha F. "Population structure, distribution and relative abundance of the blue shark (*Prionace glauca*) in the Caribbean Sea and adjacent waters of the North Atlantic," Fish Res., vol. 129–130, no. none, pp. 137–152, 2012.